City Council—September 2, 2015 — Agenda Item: 26

Urban Service Area application
USA 14-01: Watsonville-Hordness /
Development Agreement application
DA 15-11: Watsonville-Hordness

Request

Urban Service Area (USA) adjustment and Development Agreement for the inclusion of two parcels within the USA totaling 9.7 acres, located on the south side of Watsonville Road, approximately 1200 ft. west of Monterey Road

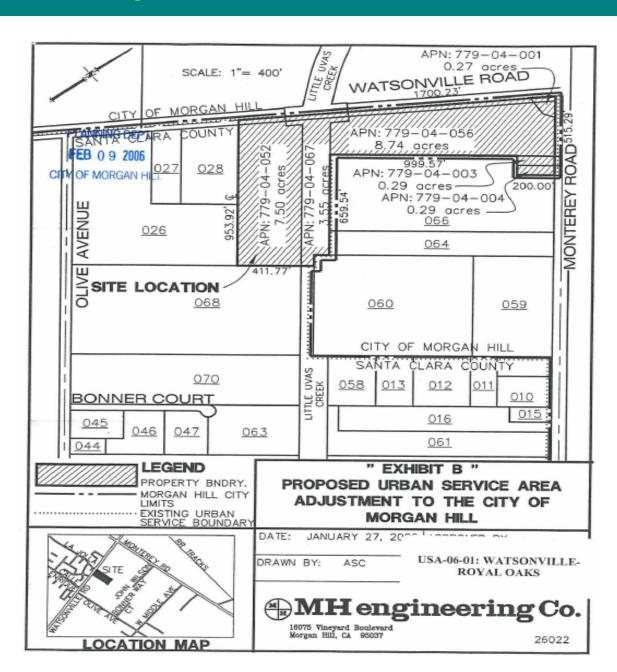
Recommendation

- Approve development agreement as contained in attached ordinance; and
- Approve resolution allowing for inclusion of the two parcels into the City's Urban Service Area boundary.



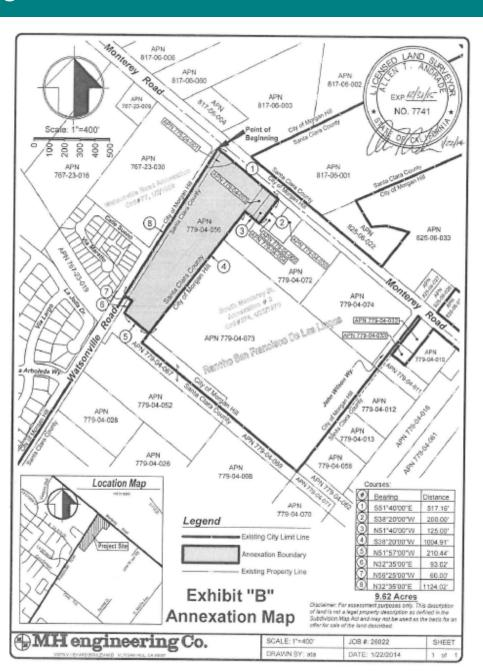
City Council—September 2, 2015 — Agenda Item: 26

Area contained in Urban Service Area application USA 06-01: Watsonville-Royal Oaks



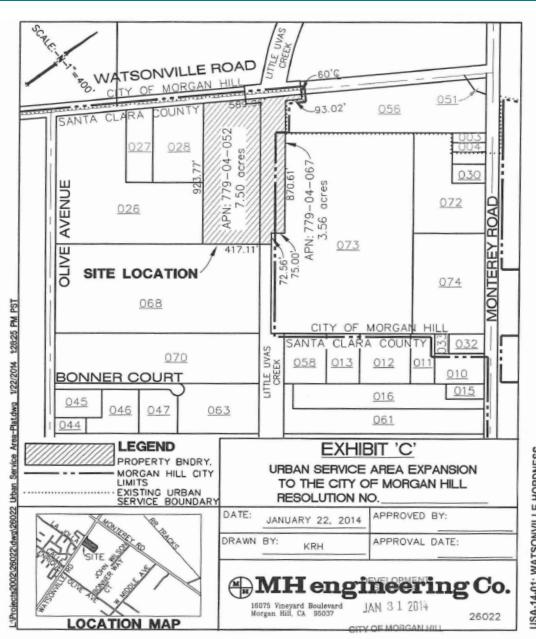
City Council – September 2, 2015 – Agenda Item: 26

Area included in City Limits with annexation application ANX-13-01: Watsonville-Royal Oaks



City Council—September 2, 2015 — Agenda Item: 26

Area contained in **Urban Service Area** application **USA 14-01:** Watsonville-**Hordness**



USA-14-01: WATSONVILLE-HORDNESS